# Regional Sediment Management Program Update



# Regional Sediment Management Program Update

#### **Linda Lillycrop**

**RSM Program Manager** 

#### **Jackie Keiser**

Director, RSM Center

#### Katie Brutsche

Deputy RSM Program Manager

#### **Jeff McKee**

HQ, Proponent Navigation Business Line Manager

#### Jeff Lillycrop

ERDC Technical Director, Civil Works & Navigation

#### **Eddie Wiggins**


ERDC Assoc. Technical Director, Navigation



# Regional Sediment Management... Est 1999, CERB Charge

A systems approach to <u>deliberately</u> manage sediments in a manner that maximizes natural and economic efficiencies to contribute to sustainable water resource projects, environments, and communities.

- Recognizes <u>sediment</u> as a <u>valuable resource</u> for Healthy Systems
- Regional strategies <u>across multiple projects</u> and <u>business lines</u> to achieve <u>short & long-term</u> <u>economic & environmental</u> value & benefits
- Enhances relationships with stakeholders & partners to better manage sediments across a region (local actions w/regional benefits)
- Share data, tools, technology, and lessons learned



# RSM I Districts

The grate RSM Across Projects and Authorities

Navigation **O&M** 

Continuing Authorities Program Dredge Material Mgmt Plans Feasibility Studies

Other

### Construction











#### **RSM Process**

# Understand the Region

Regional Sediment Budget

- ID Sediment Sources & Needs
- ID Gaps in Knowledge
- Plan to Improve Knowledge

Opportunities Strategies

ID & Evaluate
RSM Opportunities
For Optimizing Use of Sediments

Develop "RSM Strategies" to Implement RSM Opportunities

Take Action – Construct

**Implement Construct** 

Calculate Value Added, Benefits, Cost Savings

Incorporate as Standard Practice

Share Successes/Lessons Learned

Communication
Coordination
Collaboration

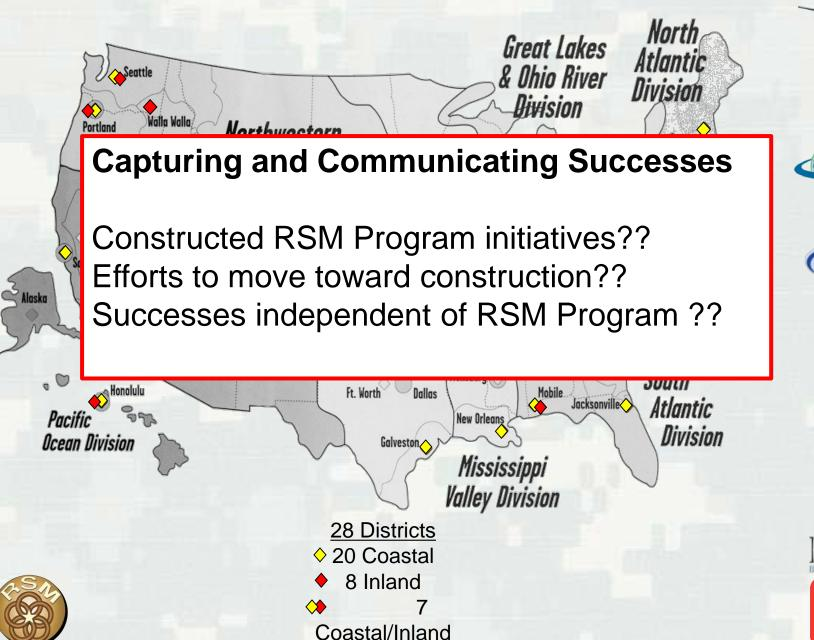
USACE (Planning, Engineering, Operations...)

Partners Stakeholders

> Resource Agencies



# RSM Participation (2000-2016)



FRDC IWR-HFC















#### FY16 RSM

#### **Districts**

LRB Lake Erie Sediment Budget Report

LRC IL North Shore Sediment Budget & RSM Strategy

POH Sunset Beach Oahu Sediment Budget & RSM Strategy

NAE Saco Bay Sediment Budget & RSM Strategy

SAJ Puerto Rico Sediment Budget & RSM Strategy

SAW Carolina Beach Inlet Sediment Budget & RSM Strategy

NAP Barnegat Inlet & Bay System Sediment Budget/Strategy

NWP Lower Columbia River RSM Strategy

NAO James River Navigation Channel, RSM Strategy

POH American Samoa Utulei Beach RSM

SAJ Tampa Bay RSM Ecosystem Restoration Strategies

SWG GIWW-Corpus Christi Ship Channel Shoaling Reduction & Tools

LRC Improving Effectiveness Nearshore Placement S Lake MI

SAJ Palm Beach Harbor/Lake Worth Inlet Nearshore Placement

SAM/SAJ Eval FL Turbidity Compliance Issues w/Nav Projects

SAM BU Dredged Material: Fill Oyster Dredge Holes Mobile Bay

SAD RSM Strategy Pilot Tool

NAO Lower Chesa Bay/Eshore Cost Analysis local vs regional approaches

SAJ/ERDC True Cost of Dredging Analysis

NAP Data Management Major NAP Navigation Projects

MVR Sangamon/Illinois River Sedimentation Reduction

NWS Feas Skagit Bay nearshore placement downdrift Swinomish Nav Ch

NWO Evaluating Impacts of Increased Sediment Load MO/MI Rivers

SAM Alternate Training Work Construction Methods Using Dredge Material

NWK Milford Lake Reservoir Sediment Mgmt Workshop/solutions

NWP Optimizing Fall Creek Reservoir Flush TMDL's

NWS Ediz Hook post-dam removal shoreline change

NAN Stakeholder Mtg Sandy Hook Channel Sediment Mgmt

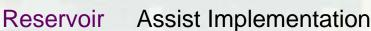
#### \*R&D/Tech Transfer

Nav Data Integration Framework **RSM Strategy Tool** RSM Implementation Database/Tool **RSM Portal** Sediment Budget Analysis System **CE-Dredge Dredging Manager CE-Dredge Decision Support Tool** Sediment Analysis & GeoApp Nearshore Berm Guidance/Tools Sediment Mobility Tool **Depth of Closure Database Benthic Mapping Demonstration** CIRP/NCMP/NavSYS/DOER Applications

\*Collaboration w/ Districts & R&D Programs



Sediment Budget/RSM Strategy Address RSM Issue Reduce River Sedimentation





## Outreach

#### Stakeholder/Training Workshops

MVR Governors Conference Mgmt of IL River System, Oct 2015

CHL AdH Hydrodynamics and Sediment Workshop, SPA, Dec 2015

SAJ Tampa Bay RSM Ecosystem Restoration Strategies Workshop, Jan 2016

SAJ Puerto Rico Workshop, Jan 2016

NAD Coastal Mayors Mtg, Mar 2016

CHL LTFATE/PTM training, NAO, May 2016

NWP Mouth of Columbia River Science & Policy Workshop, May 2016

POH American Samoa Workshop, July 2016

NWK Reservoir Sedimentation Workshop, July 2016

LRE Interpreting Sediment in the Field: Theory & Methods, July 2016

SAM Mobile Bay Interagency Working Group, Quarterly

#### **Articles**

Collaboration & Public Participation COP Newsletter: RSM on the IL River, MVR, Jan 2016 ASBPA Coastal Voice Newsletter:

CHL/SAJ, Research on Nearshore Placement at Vilano Beach, Feb 2016 NWO/HEC - LAO People's Democratic Republic: RSM, Reservoir Sediment Mgmt

#### **Conferences**

ASBPA Conference, New Orleans, Oct 2015

ASBPA Summit, Washington, DC, Jan 2016

TRB-Committee on Marine Transportation, DC, June 2016

River Flow 2016, St Louis, MO, Jul 2016

CERB, Puerto Rico, Aug 2016

ASBPA Conference, Long Branch, NJ, Oct 2016

Send info!! Agendas, briefs, papers, etc

## FY15/16 Program Publications – 18 Technical Notes, 6 Technical Reports

CHETN-XIV-40	Saco Bay, Maine: Sediment Budget for Late-20th Century to Present	NAE/ERDC
CHETN-XIV-41	Regional Sediment Management (RSM) Strategy for Mobile Bay, Alabama	SAM/ERDC
CHETN-XIV-43	Reservoir Sediment Mgmt Workshop for Tuttle Creek Lake & Perry Lake Reservoirs KS River Basin	NWK
CHETN-XIV-44	Alts Reduce Shoaling GIWW & Prevent Erosion of Barrier Islands along N Shoreline W Galveston Bay	SWG/ERDC
CHETN-XIV-45	Identification of Alternatives to Reduce Shoaling in the Galveston Entrance Channels, Texas	SWG/ERDC
CHETN-XIV-46	Flocculation and Settling Velocity Estimates for Reservoir Sedimentation Analysis	ERDC
CHETN-XIV-47	Potential RSM Projects; West Maui Region, Maui, Hawaii	POH
ERDC/CHL TR- 16-3	NE Florida RSM Implementation Strategies & Recommendations Nassau & Duval Co, Florida	SAJ
ERDC/CHL TR- 15-9	Modeling of Nearshore Placed Dredged Material	CHL/LRB
	In Publication	
Technical Note	Applying 1D Sediment Models to Reservoir Flushing Studies: Measuring, Monitoring, and Modeling Spencer Dam Sediment Flush with HEC-RAS	NWO/IWR
Technical Note	Environmental Benefits of Restoring Sediment Continuity to the Kansas River	NWK
Technical Note	Reservoir SEDiment MANagement (SEDMAN) Technologies Interactive Web Interface: An Overview	ERDC
Technical Note	Benefits & Lessons Learned:Maintenance Dredging Projects using Gov't Shallow-Draft Dredges SAJ	SAJ/ERDC
Technical Note	Beach and Morphology Change Using Lidar	SAJ
Technical Note	Regional CMS Modeling; Southwest Florida Gulf Coast	SAJ
Technical Note	Regional Sediment Management (RSM) Assessment of Longboat Pass, Manatee County, FL	SAJ
Technical Note	Passage Key Inlet, Florida; CMS Modeling and Borrow Area Impact Analysis	SAJ
Technical Note	Identification of Challenges and Opportunities for RSM and EWN within Inland USACE Districts	ERDC/NWO/NWI
Technical Note	Atlantic Coast of MD, Sediment Budget Update: Tier 2, Assateague Island & Ocean City Inlet	ERDC/NAB
Technical Note	Charleston Harbor Dredged Material Beneficial Nearshore Placement	SAC
Technical Report	RSM Strategies for the Vicinity of St. Augustine Inlet, St. Johns County, Florida	SAJ
Technical Report	Sediment Transport Analysis; Port Orford, Oregon	NWP
Technical Report	Sediment Budget Analysis; Masonboro Inlet, North Carolina	SAW
Technical Report	Charleston Harbor Dredged Material Beneficial Nearshore Placement	SAC

# RSM Inland Meeting, March 15-16, 2016

#### **Actions**

- Section 14 Emergency Streambank and Shoreline Protection
  - Capture lessons learned
- ID risks as dredging costs increase
- ID benefit river sediment mgmt upstream to downstream system
- Outreach need for RSM before it has to be dredged
- ID Future impacts if RSM is not implemented
- Capture past RSM for sediment use
- Pilot projects to address challenges
- True cost of reservoir bypassing or not
- Regulatory standardization across states
- Reservoir Sustainability Plans
- RSM University: Corps and Stakeholder Education and Training







# ASBPA 2016 USACE Award Mobile District & Interagency Working Group RSM Teams



## RSM FY17 Proposals: Due 22 July 2016

- > Supports RSM Principles and Practices
- > Takes action to optimize and move sediment
- > Reduces lifecycle costs/Increases benefits or value added
- > Innovative solutions:
  - Links multiple projects, business lines, programs, projects
  - Develops new capabilities or techniques.
- Utilizes existing/enhances Corps tools & builds Corps expertise
- National significance & product transferability
- > Technical Transfer:
  - Communicate lessons learned / Publish results
  - Calculate benefits/value-added
  - Participation in Annual RSM IPR & Workshop
- Establish/Participate Interagency/Stakeholder Working Group
- > Past Performance: Completed Products, Milestones, Participation






#### RSM.USACE.ARMY.MIL



Special Topic Webinars
Tools, Technologies, Implementation

#### RSM Technical Notes, Reports, Manuals, Conference Papers



Bi-Monthly RSM Conference Calls Webinars



























